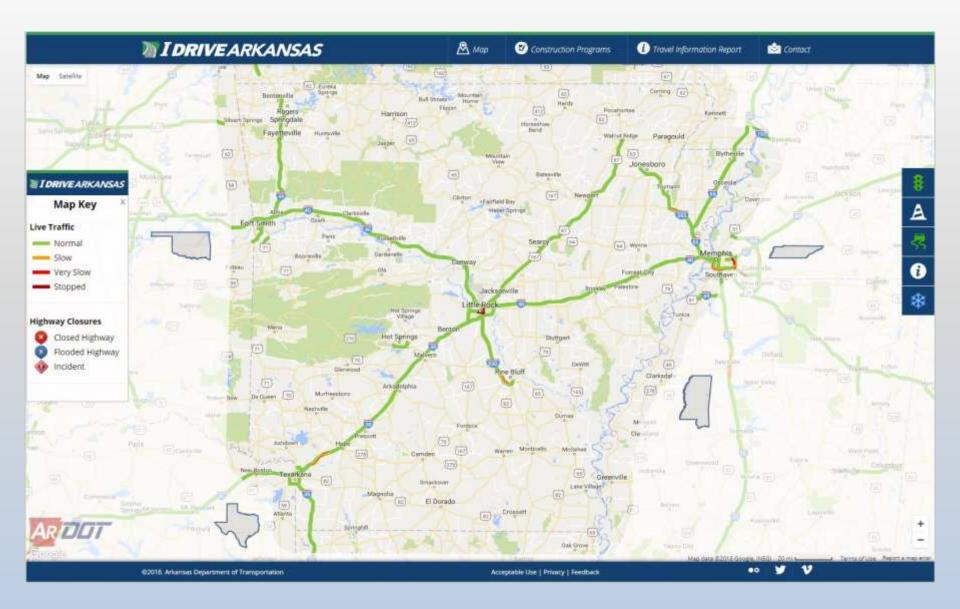
Danny Straessle Public Information Officer ARKANSAS DEPARTMENT OF TRANSPORTATION

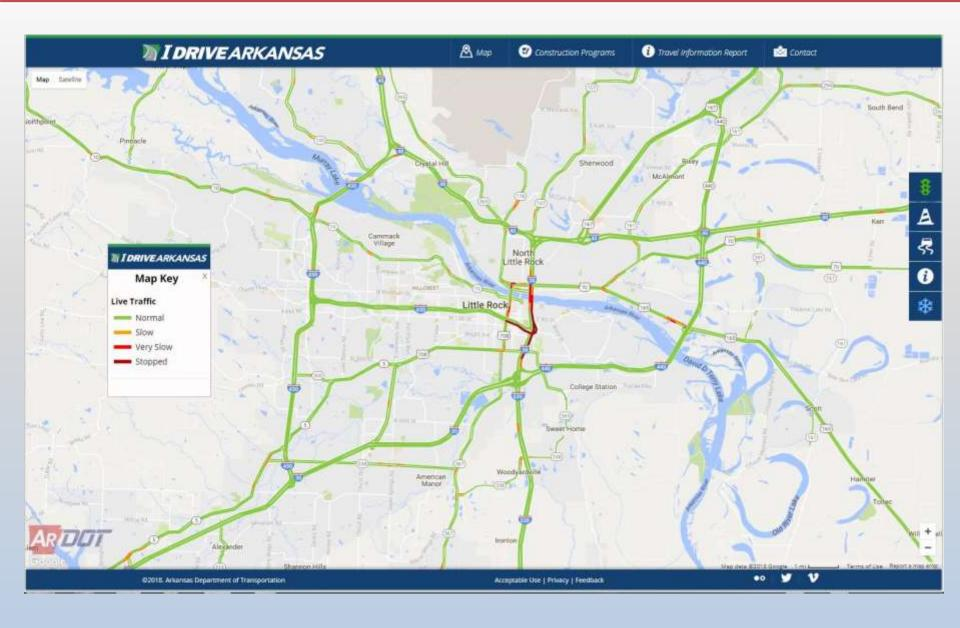
Arkansas Emergency Management Association Conference

Friday, August 31, 2018

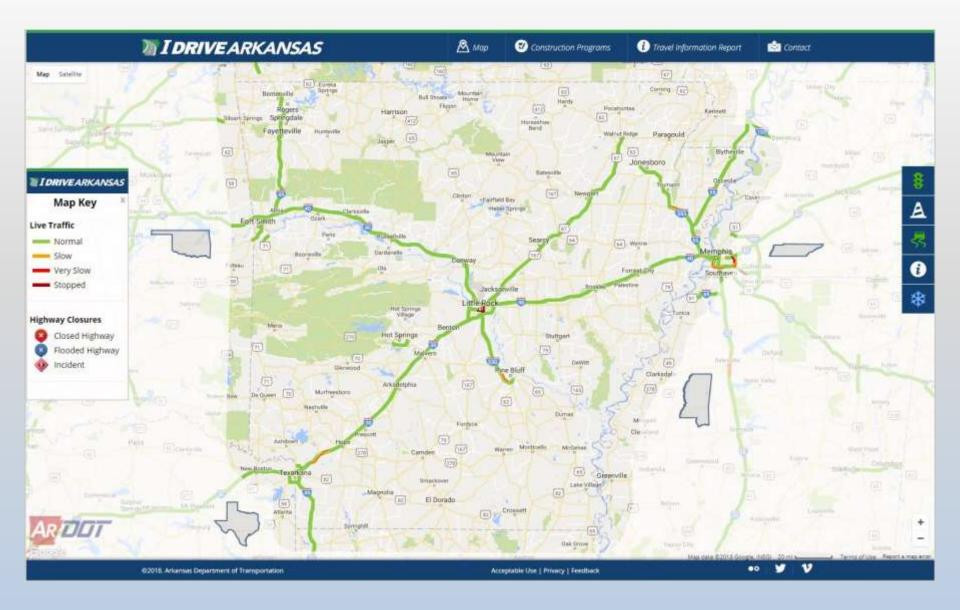




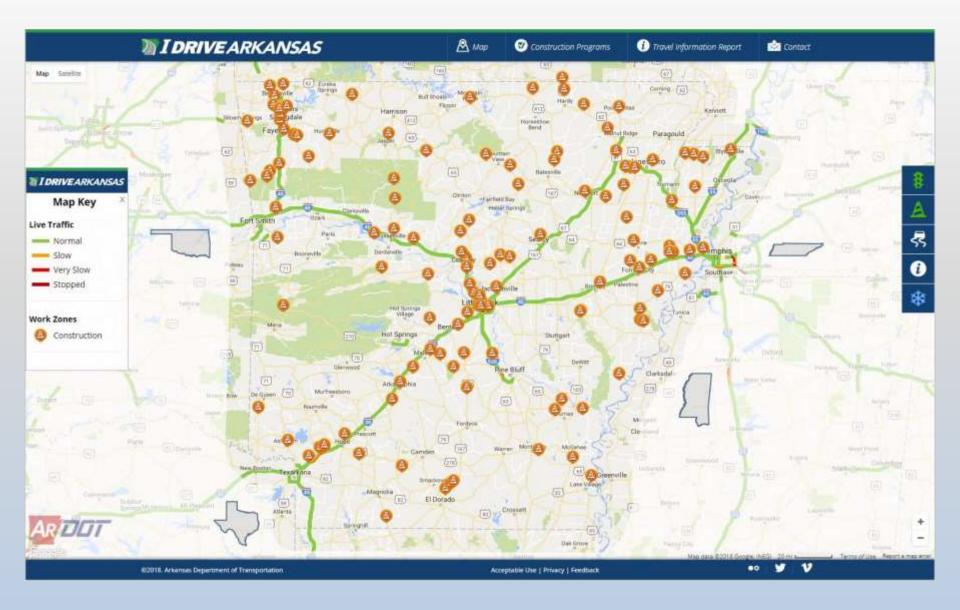




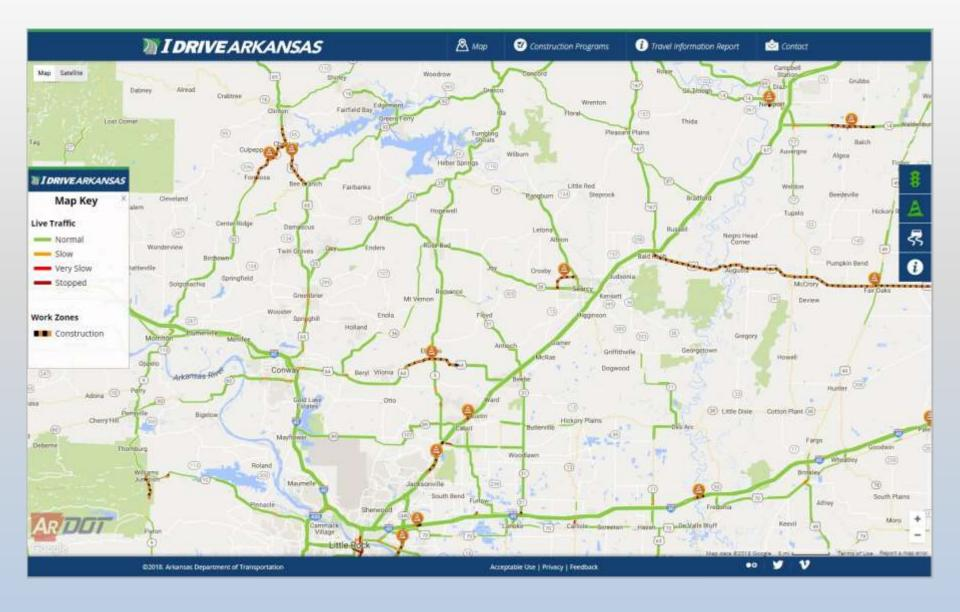




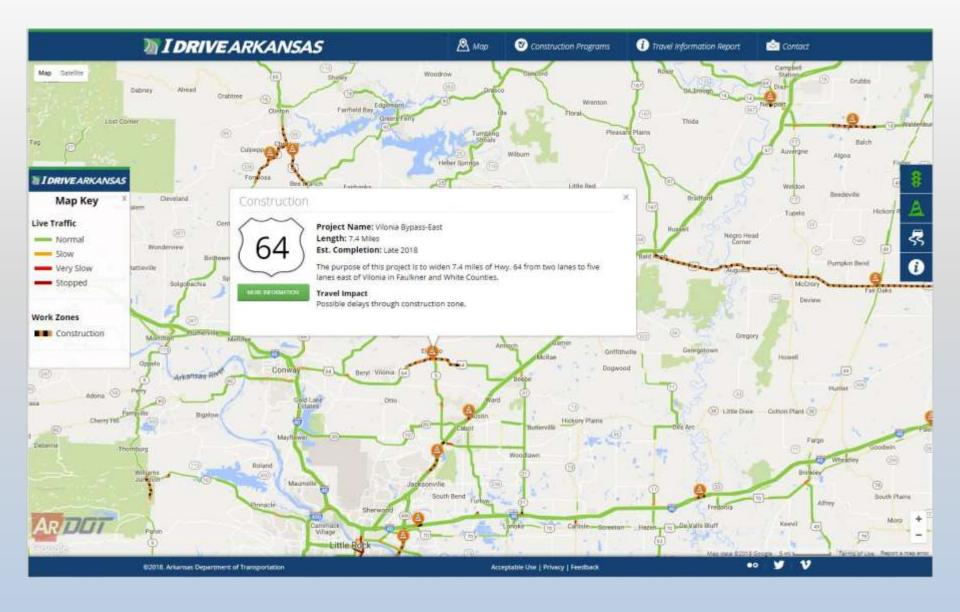









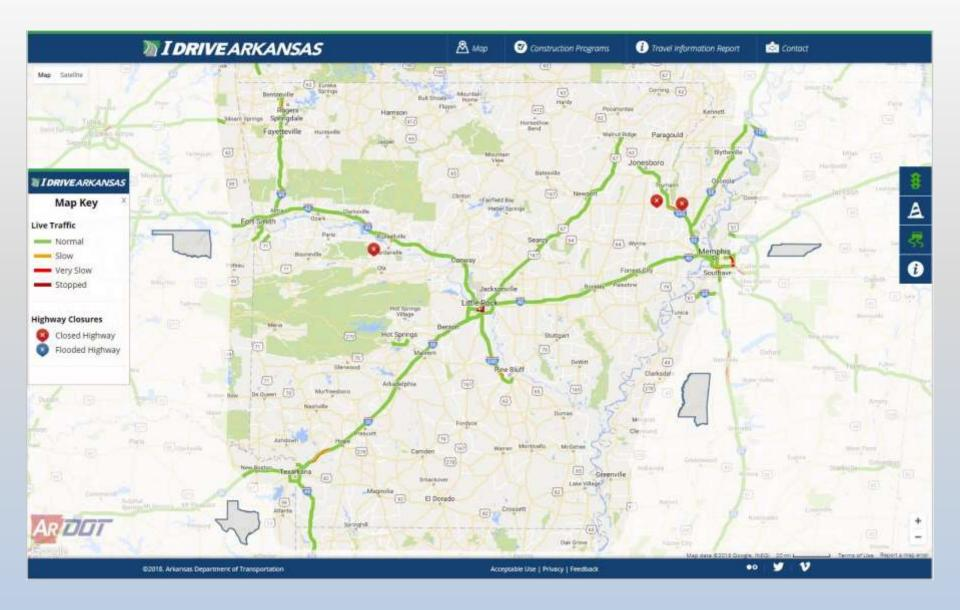




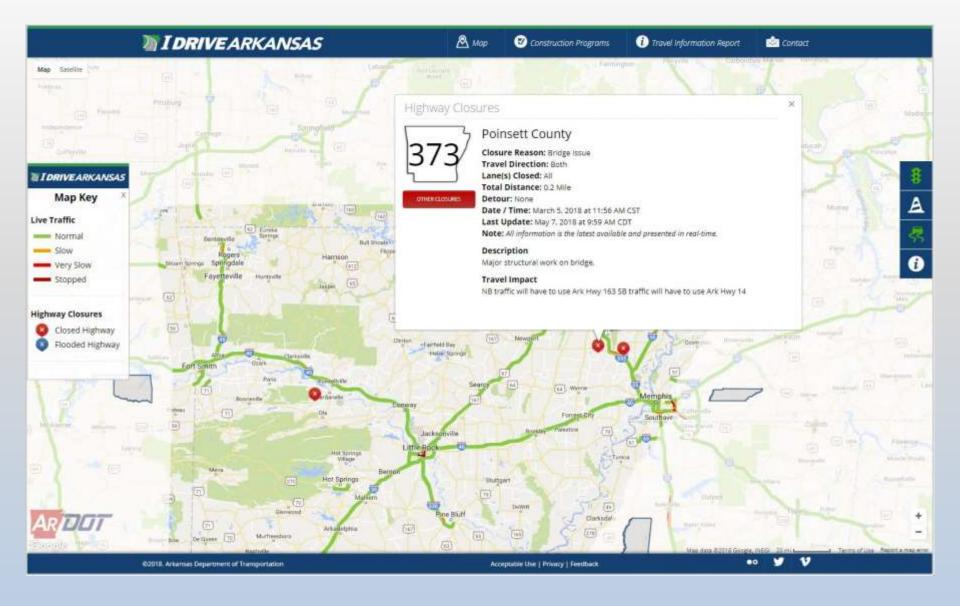




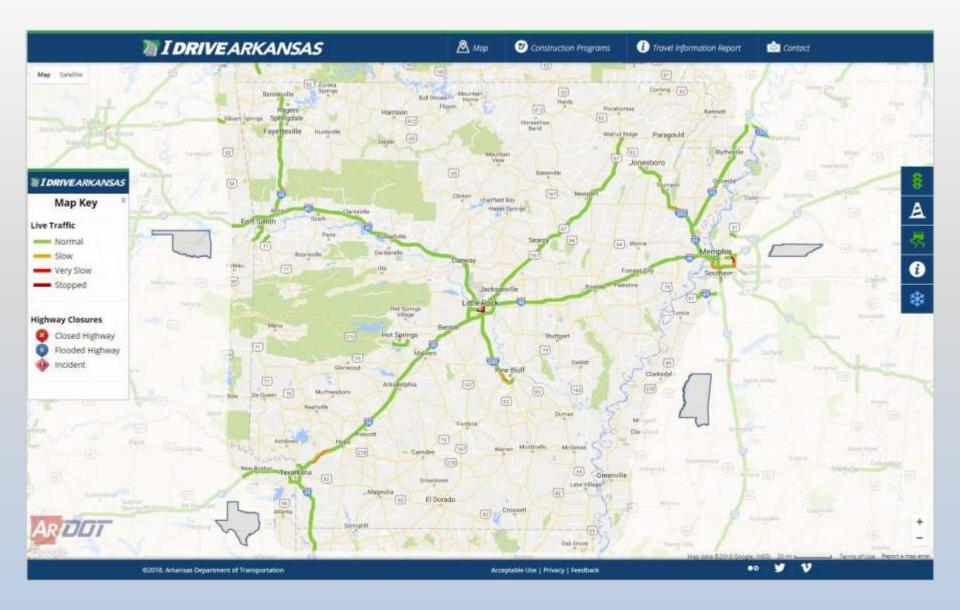




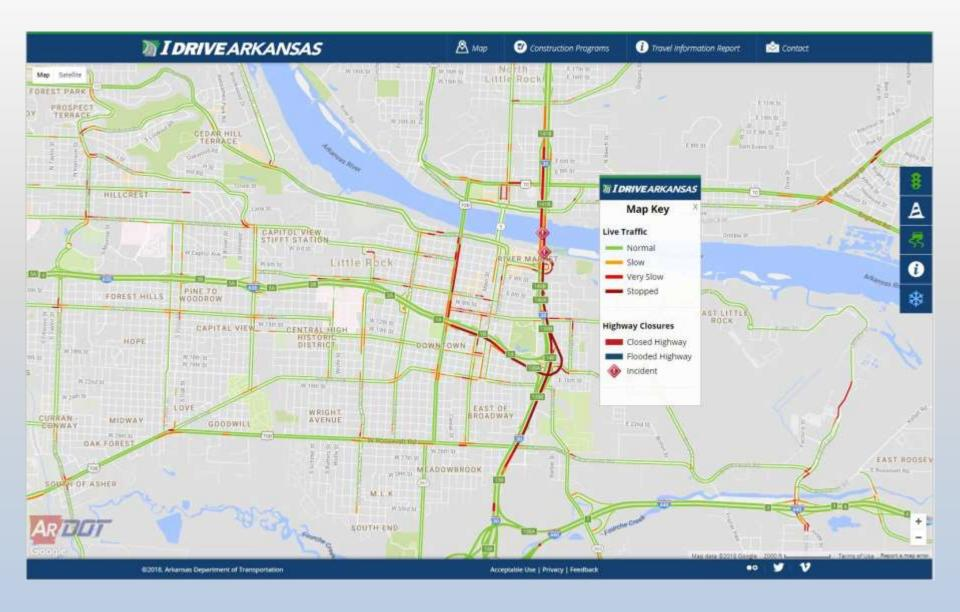




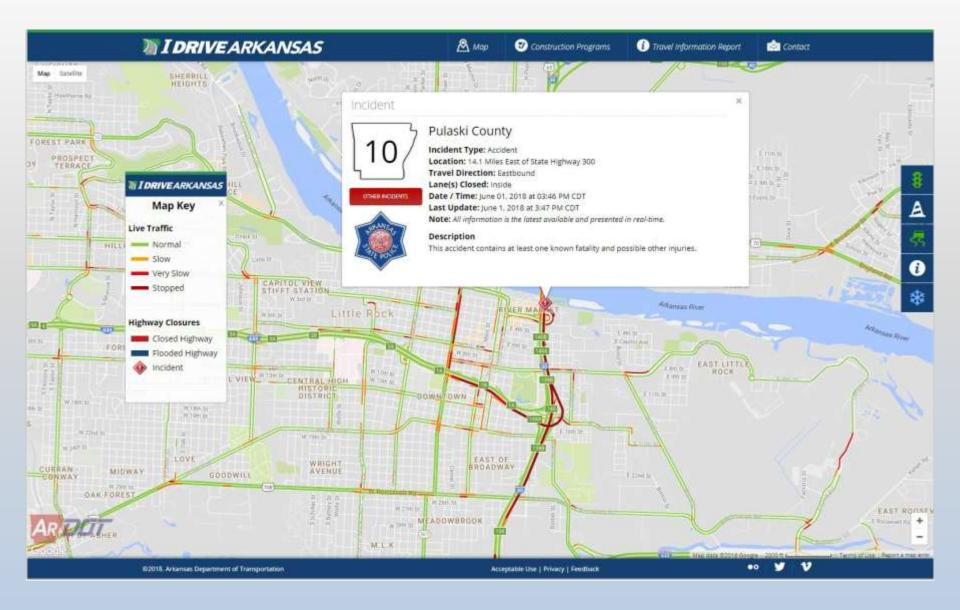




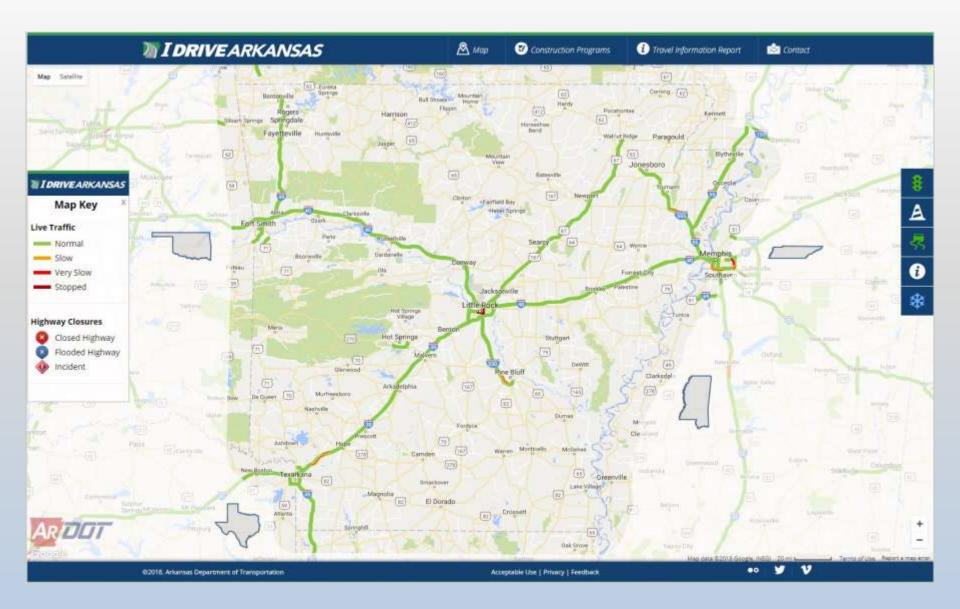




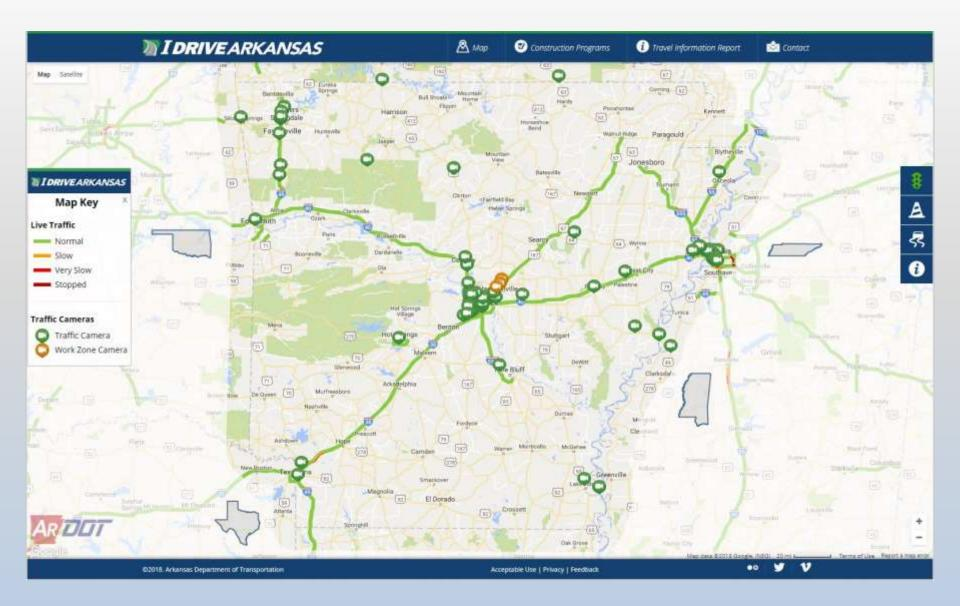




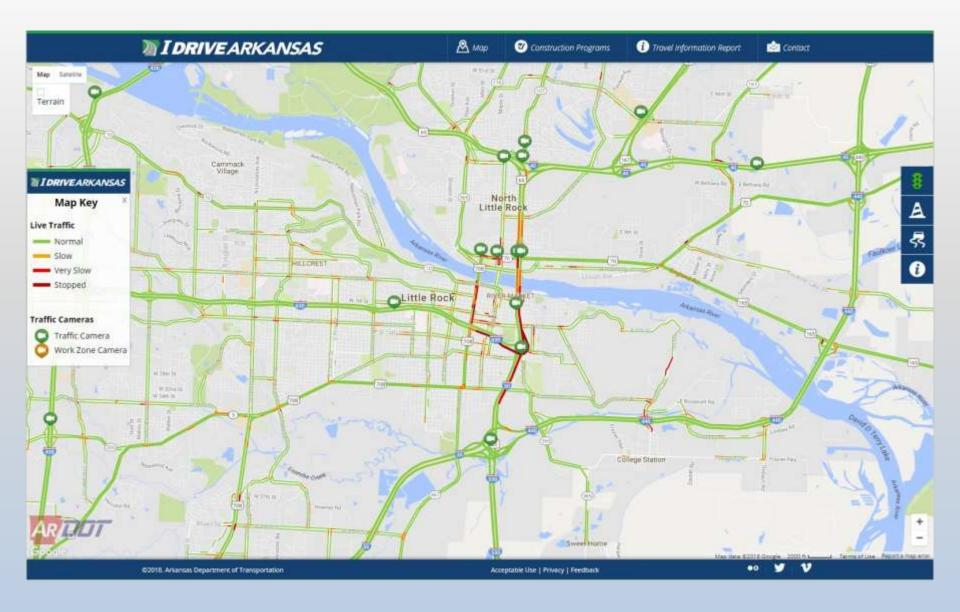




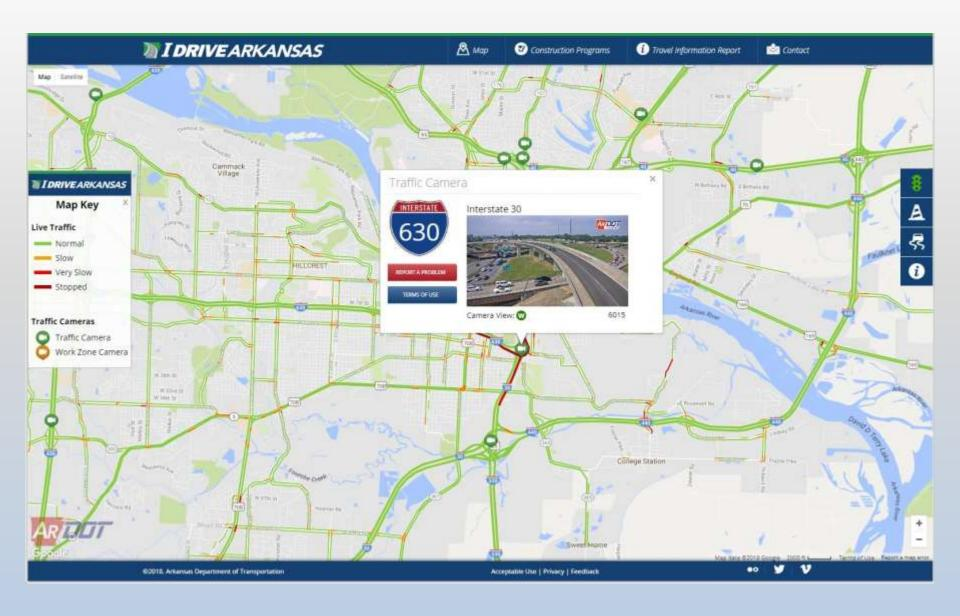




































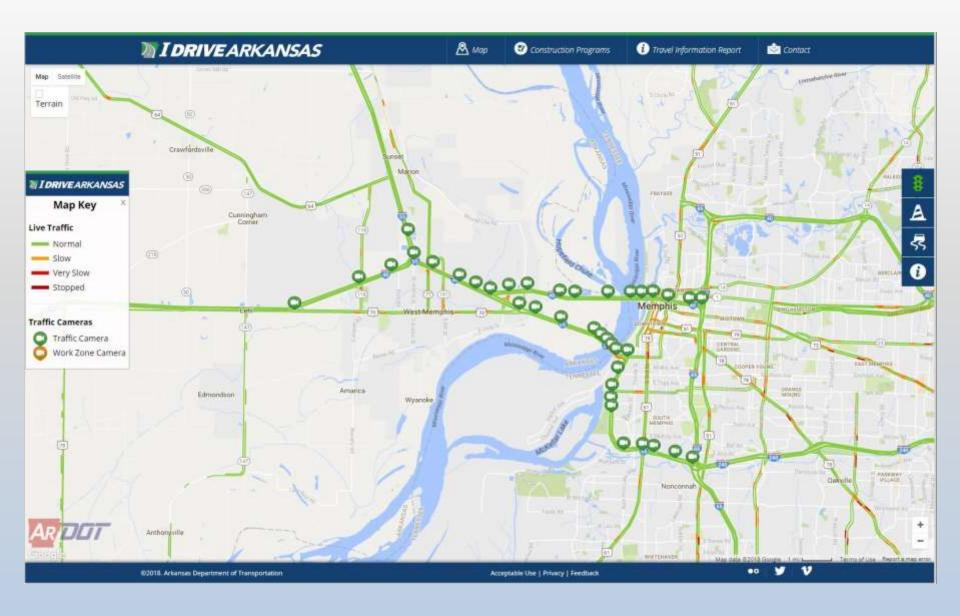








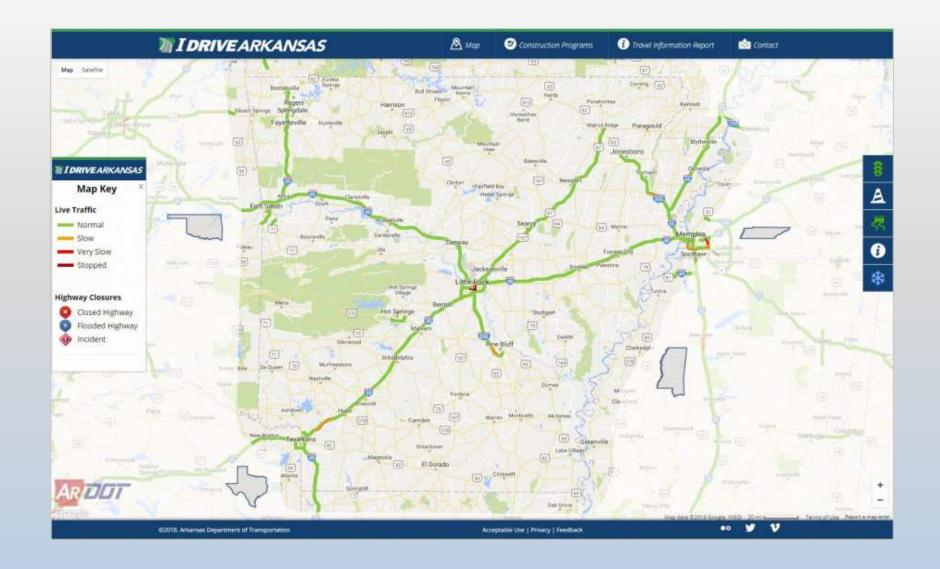




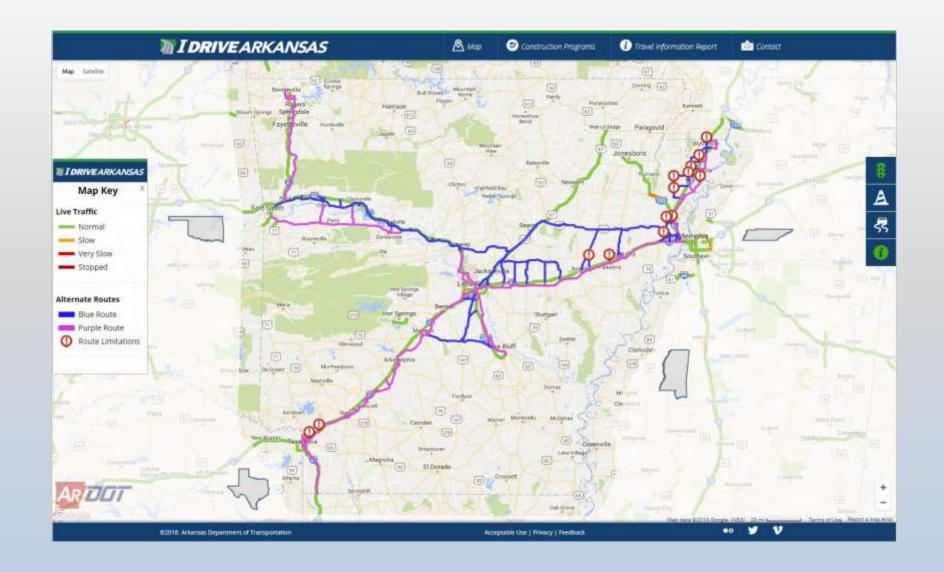




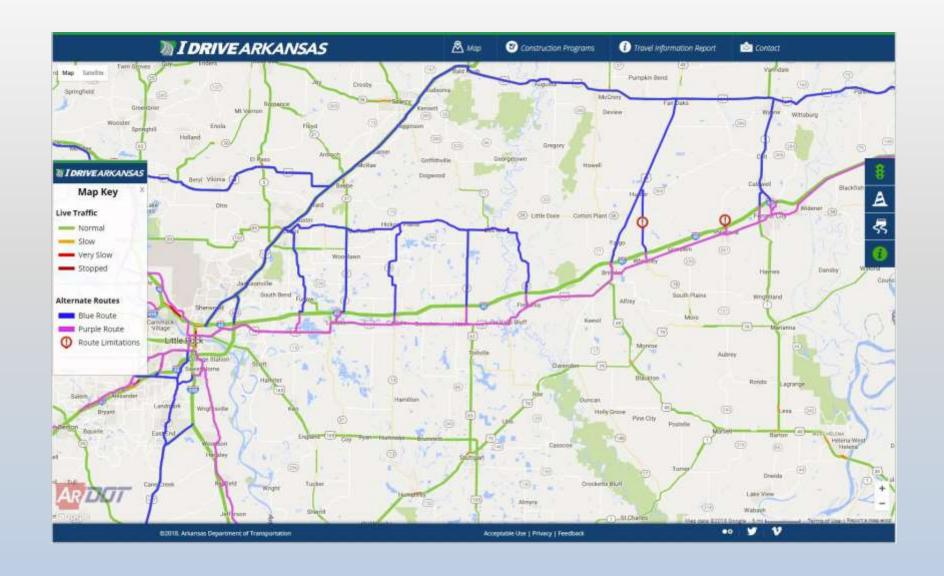




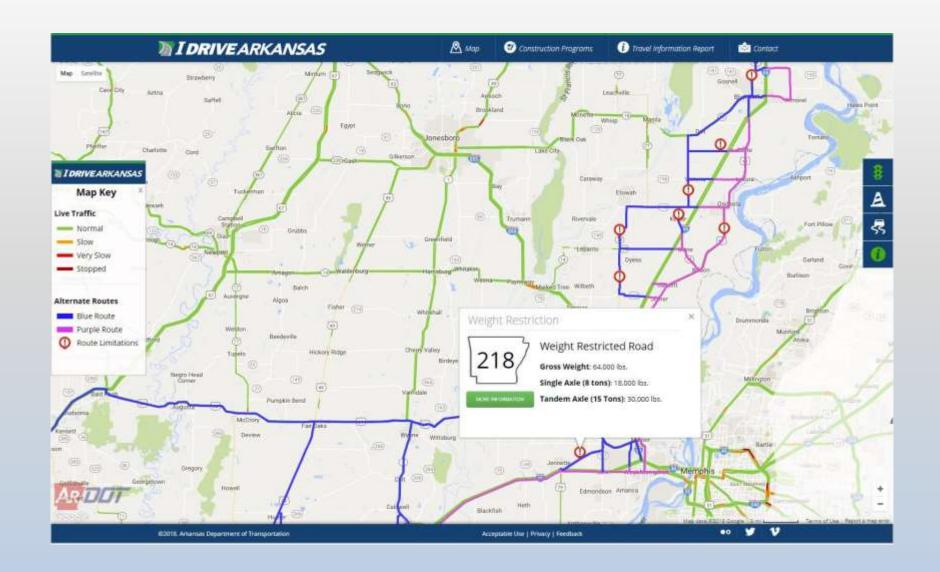









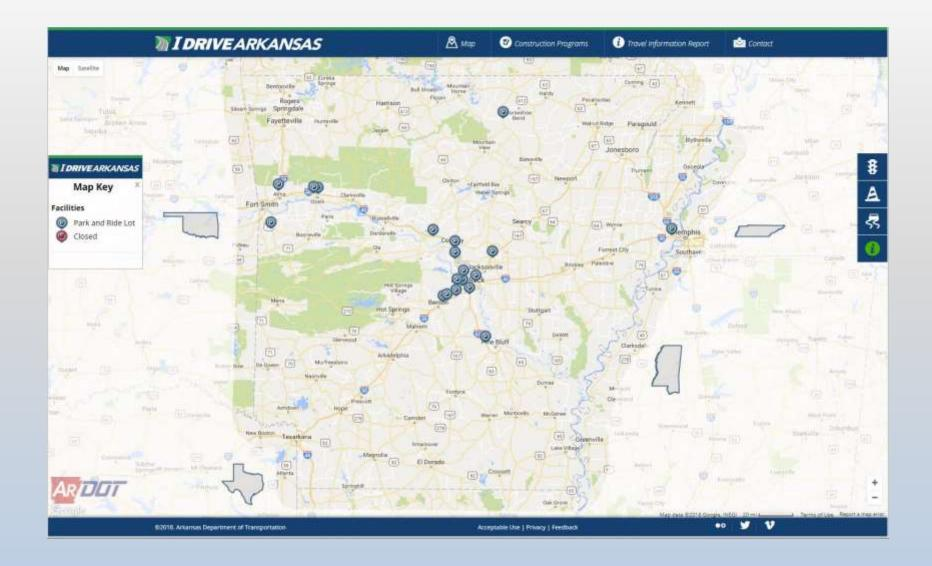









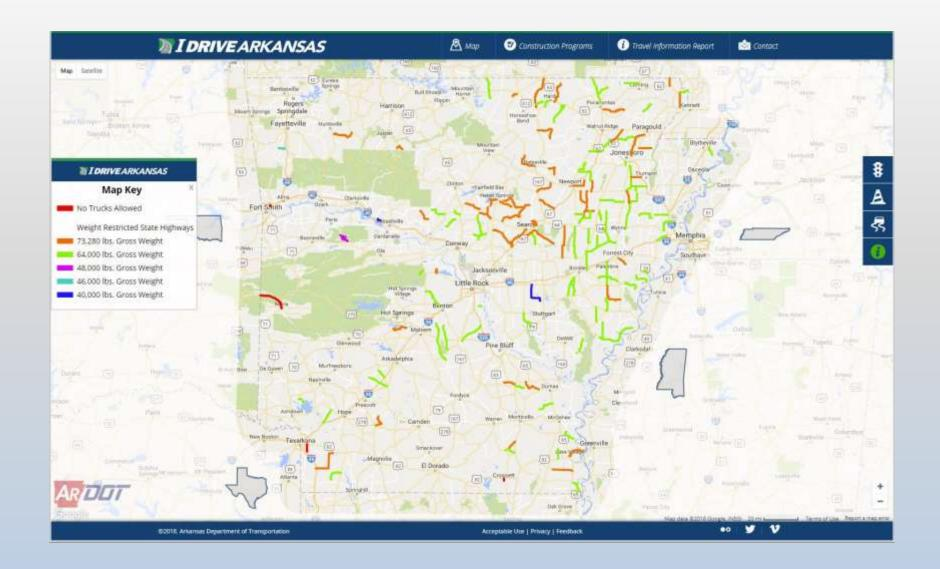




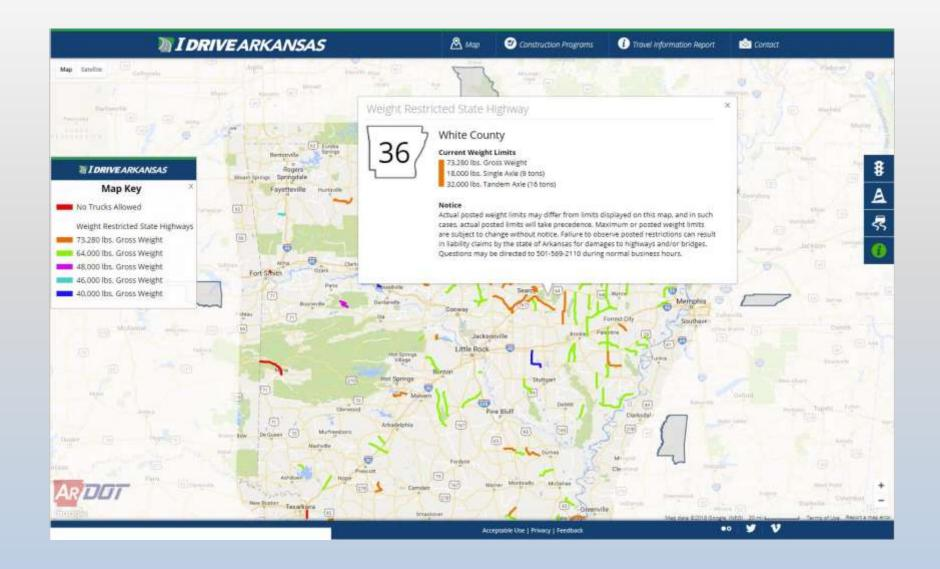









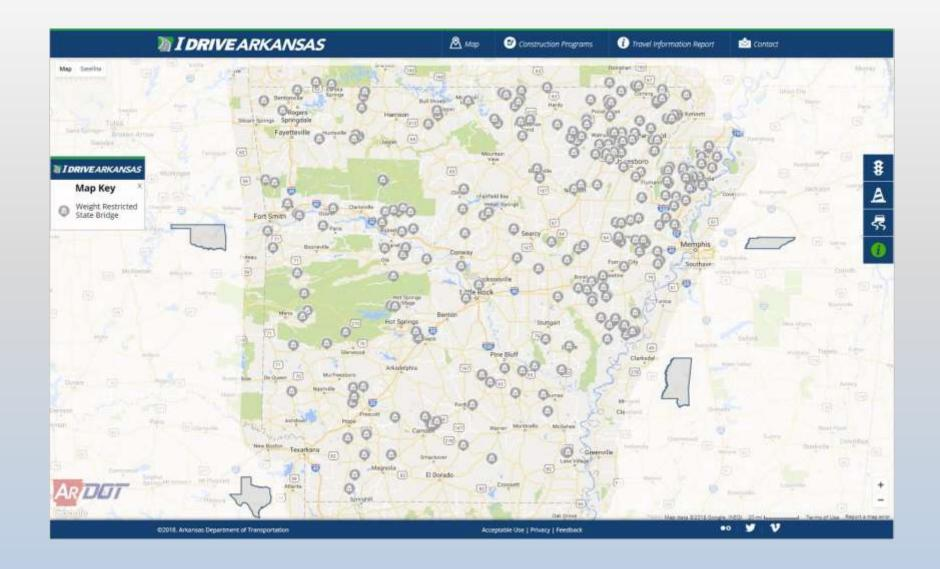









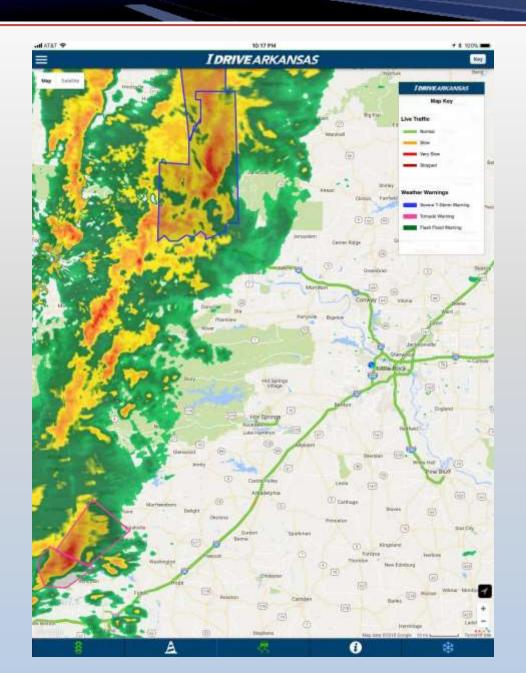




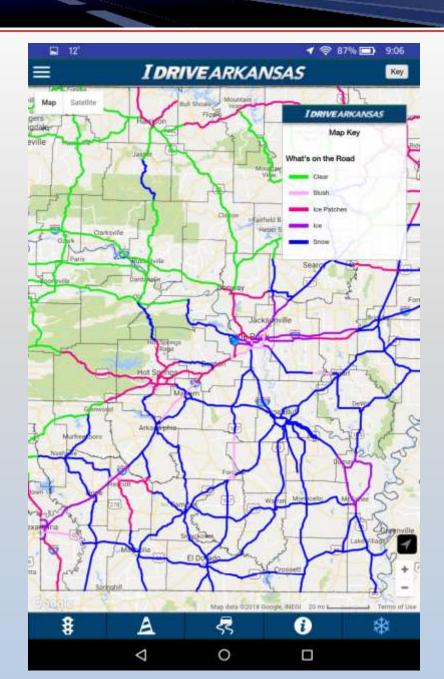






















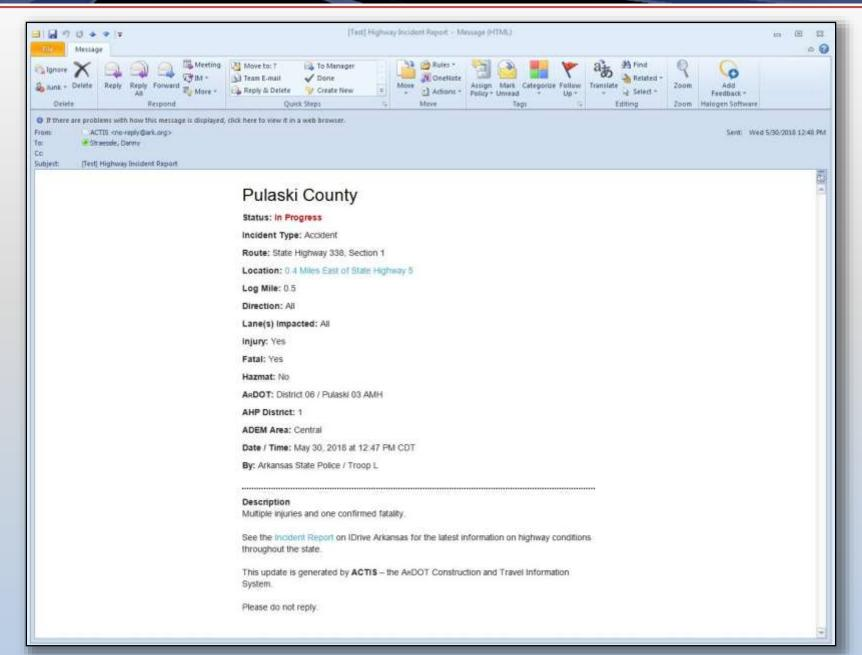


Construction and Travel Information System

A Danny Straessle •











Pulaski Co: I-40 WB right lane closed to repair damage from a previous accident. The closure will be tonight, 9:00 pm - 6:00 am between the Valentine Rd. & Hwy. 391 (Galloway) overpasses (mm 160 - 161) just E. of NLR. Monitor traffic at IDriveArkansas.com.

#artraffic



5:30 PM - 30 May 2018





Pulaski Co: (UPDATE) Hwy. 67/167 left lane is now open after wrecker removed stalled vehicle near LRAFB Exit 11 in Jacksonville. Monitor at IDriveArkansas.com. #artraffic #cnatraffic



6:45 AM - 25 May 2018





Advisory: Heavy rain has prompted numerous traffic delays and a flood warning in the Little Rock metro. Use caution if driving. Monitor weather at weather.gov/lzk Traffic conditions at IDriveArkansas.com. #artraffic #cnatraffic







Hempstead Co: (UPDATE) I-30 WB left lane is open W. of Hope (mm 20). The right lane will remain closed for several hours. WB drivers should consider Exits 46 or 44 or Exit 31 to Hwy. 67 as an alternate route. Monitor traffic at IDriveArkansas.com. #artraffic #swatraffic



4:35 PM - 18 May 2018






Hempstead Co: (UPDATE) Police are not yet providing an estimate when lanes will reopen on I-30 WB near Hope (mm 20). ArDOT will provide updates when we receive them. Thanks for your patience. Monitor at IDriveArkansas.com. #artraffic #swatraffic



1:16 PM - 18 May 2018







































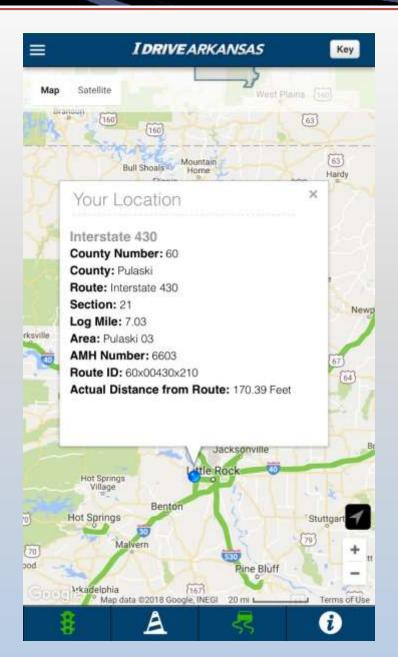






Highway Incident Reports 501-569-2469







ARDIT Construction and Travel Information System


A Danny Straessle •





I DRIVE ARKANSAS









- Contact Us
- Ask a Question
- Report a Problem
- Report Littering
- Request a Map
- Adopt a Highway
- Feedback





Central Office Headquarters

Physical Address

10324 Interstate 30 (Exit 130) P.O. Box 2261 Little Rock, AR 72209 501-569-2000

Contact Us

Mailing Address

Little Rock, AR 72203

Map It





AHTD Offices

Name	Address	Phone
Central Office Headquarters	10324 interstate 30 (Exit 130) Little Rock, AR 72209	501-569-2000
District One	2701 U.S. Highway 64 Wynne. AR 72396	870-238-8144
District Two	4900 Highway 65 South Pine Bluff, AR 71601	870-534-1612
District Three	2911 Highway 29 North Hope: AR 71801	870-777-3457
Chinadas Casa	200 Counting David	470 484 5305

Acceptable Use | Privacy | Feedback

.0 Y V





